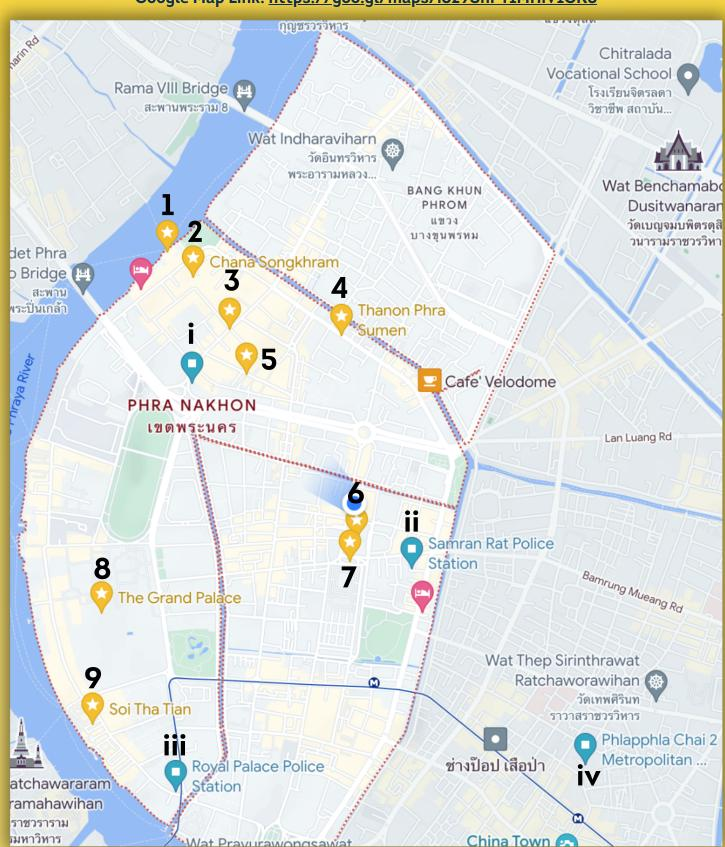
# DISCOVER **PHRA NAKHON**

"DISTRICT WITH WIDE RANGE OF ENTERTAINMENT"

# Map of Phra Nakhon District, Bangkok

(曼谷帕那空区地图)

Google Map Link: https://goo.gl/maps/i629SnPT1MHiV1CK6



# Map Legends (地图信息)

Border of Phra Nakhon - area within the <u>red</u> dotted line

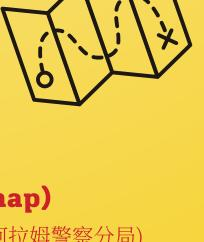
## Tourist sites (旅游网站)

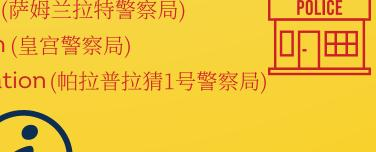
- 1. Phra Athit Area (普拉阿提地区)
- 2. Chanasongkhram Area (查纳松克拉姆地区)
- 3. Ram Buttri Alley (拉姆布特里巷)
- 4. Phra Sumen Area(普拉苏门地区)
- 5. Khao San Road (考山路)
- 6. Lan Khon Mueang (Civic Plaza) (蓝孔雀)
- 7. The Giant Swing(大秋千)
- 8. The Grand Palace (曼谷大皇宫)
- 9. Tha Tian/Tha Tien Area (塔田地区)

## Police Stations (in blue icon in the map)

- 1. Chana Songkhram Police Station (恰那松柯拉姆警察分局)
- 2. Samran Rat Police Station (萨姆兰拉特警察局)
- 3. Royal Palace Police Station (皇宫警察局)
- 4. Phlapphla Chai 1 Police Station (帕拉普拉猜1号警察局)







# DISCOVER **PHRA NAKHON**

"DISTRICT WITH WIDE RANGE OF ENTERTAINMENT"

Important information for your safe travel

(有关您安全旅行的重要信息)



Emergency Numbers (紧急电话 - 中文)

- 191 Police (General Emergency Call) (报警急救电话)
- 1193 Highway Police(高速公路警察电话)
- 1155 Tourist Police(旅游警察电话)
- 1646 BMA Emergency Service Center (曼谷急救中心热线)
- 1669 Emergency and Medical Services(全国紧急援助热线)
- 1554 Ambulance and Rescue (救护车和救援热线)
- 02-134-4077 Tourist Assistance Center Ministry of Tourism and Sports (TAC) (泰国旅游体育部的游客协助中心热线)



Application for notifying disasters (灾情通报应用软件)

- "TDA Thai disaster alert application": Disaster alert for your safe travel in Thailand.
- Real-time notification on approaching disasters in your area. TDA will provide you with area-specific disaster early warning messages and instruction right on your smartphone.
- Can be downloaded in both Google Play (Android) and Apple App store (iOS).

### 中文

- "TDA-泰国灾害预警应用软件"为您在泰国的安全旅行提供 灾害预警。
- TDA将实时通知您所在的地区可能即将发生的灾害。同时 TDA将在您的智能手机上为您提供特定地区的灾害预警信息 和指示。
- 此应用软件可以在Google play(安卓)和苹果应用商店(ios) 下载。



Thai Disaster Alert (TDA) Application

# **Application for Transportation**



Viabus: Application for bus GPS tracking





Bolt

Transport delivery application





# DISCOVER PHRA NAKHON

"DISTRICT WITH WIDE RANGE OF ENTERTAINMENT"

PHRA BOROM MAHA **RATCHAWANG** 

> Tourists can find numerous decorated lights in various places which are very fascinating in the nighttime. Additionally, the location situated next to the Chao Phraya River, which is recognized for its tranquility and and peace, has contributed to the area's breezy and pleasant ambiance. Numerous restaurants can be found in this area especially in Tha Tien, suited for fine dining and drinkers who want a peaceful place to enjoy their time.



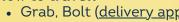




# PHRA BOROM MAHA RATCHAWANG

游客在这里可以看到无数的灯光点缀 着大皇宫, 非常迷人。此外, 大皇宫 位于湄南河(昭披耶河)边。以宁静 祥和著称的湄南河促成了该地区令人 轻松愉快的氛围。这个地区有很多餐 馆和酒吧,尤其是Tha Tien地区。 这个地区适合那些想要在安静的地方 享受美食和饮品的人们。

### How to travel?



- Grab, Bolt (<u>delivery app</u>)
  <u>Buses</u>: 1, 32, 47, 53, 82
  <u>Metro</u>: Sanam Chai MRT station

### **Police Station**



- Royal Palace Police Station (Phra-Rachawang Police Station): 79 Maha Rat Rd, Phra Borom Maha Ratchawang Subdistrict, Phra Nakhon District Bangkok 10200
  - Tel: 02-2245050 (+66 22245050)
  - E-Mail: phrachawangpolice2@ gmail.com

# PHRA ATHIT

"Phra Athit" area is known for its variation on street food restaurants and vendors. Additionally, this area is well renowned for the hidden and alternative music bars that are located across the area. Prominent tourist sites in this area are along the Phra Athit Road, Ram Buttri Alley and Phra Sumen Fort Area.



https://mgronline.com/travel/de tail/9560000117880

PHRA ATHIT

Phra Athit地区因其各种各样的街头美食、 餐馆和小吃店而闻名。此外, 该地区还以 各种独具特色的另类音乐酒吧而有名。该 地区的著名景点遍布在Phra Athit路, Ram Buttri巷和 Phra Sumen堡垒区。



How to travel? Taxis; Grab, Bolt (<u>delivery app</u>); Buses: 3, 15, 32, 53, 65, 82, A4



# **Police Station**



- Chana Songkhram Police Station
  - 20 Chakrabongse Rd, Talat Yot Subdistrict, Phra Nakhon District, Bangkok 10200

2016. Accessed via https://board.postjung.com/9611

- Tel: 02-2823166 (+66 22823166)
- E-Mail: chanasongkrampolice191@gmail.

# 3

# KHAO SAN

This area is well-known for its entertainments, places for hangouts and parties. The "Khao San" Road is one of the most popular tourist sites ever in Bangkok, Thailand especially during the nighttime. This 400 meter road consists of various pubs, clubs, bars or even hotels for resting. This area is suitable for tourists who want to party, hangout with friends individually or with local people.

考山路因其娱乐场所、聚会场所和派对场所而闻名。考山路是曼谷最受欢迎的旅游景点之一。尤其是夜幕降临的时候。这条400米长的街道由各种酒吧、俱乐部和酒店组成。这个地区适合那些想要独自参加派对或与朋友一起闲逛的游客。

### **Police Station**





- Station20 Chakrabongse Rd,Talat Yot Subdistrict,
  - Bangkok 10200

     <u>Tel:</u> 02-2823166 (+66 22823166)

Phra Nakhon District.

<u>E-Mail:</u>

 chanasongkrampolice

 191@gmail.com



Accessed via https://unsplash.com/photos/SUdepFJHzVA





Khao San Road Coordinates 13°45′32″N 100°29′50″E



How to travel?: <u>Taxis</u>; Grab, Bolt (<u>delivery app</u>); <u>Bus</u>: 3, 15, 32, 53, 65, 82, A4





Image source: Bank Sittipol, 2014. Accessed via https://shorturl.at/bdEFQ

# SAO CHINGCHA



239 Dinso Rd, Bang Khun Phrom, Phra Nakhon, Bangkok 10200

This area is also among those that are tranquil and serene at night.
One notable place in this area is the "The Giant Swing" or in Thai it is known as "Sao Chingcha" This area is suitable for casual drinkers who wants a peaceful place for drinking. Furthermore, this area is fitting for photography as well, with the "Giant Swing" (with nighttime lighting) serving as the focal point.







# SAO CHING-CHA

这个地区在夜晚也是宁静宜人的。该地区有一个著名的景点"巨型秋千"。泰语中叫"大秋千"。这个地区适合那些想要在宁静的地方享受饮酒的休闲游客。此外,这个地区也适合摄影,尤其是以大秋千(夜间有照明)作为摄影背景。



**How to travel?:** <u>Taxis</u>; Grab, Bolt (<u>delivery app</u>); <u>Bus</u>: 12, 42; <u>Metro</u>: Sam Yot MRT station

# Police Station



- Phlapphla Chai 1 Police Station
  - 447 Phlap Phla Chai Rd, Pom Prap Subdistrict, Pom Prap Sattru Phai District, Bangkok 10100
  - 。 <u>Tel:</u> 0-22262144 (+66 22262144)
  - <u>E-Mail:</u> plubpla1@gmail.com
- Samran Rat Police Station
  - 200 Bamrung Mueang Rd, Samran Rat Subdistrict, Phra Nakhon District, Bangkok 10200
  - Tel: 02-2262136 (+66 22262136)
  - E-Mail: samranrat@police.go.th